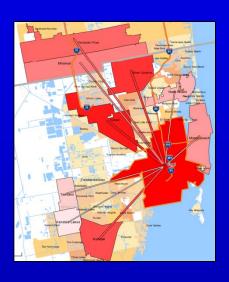
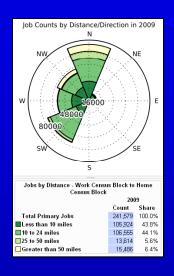
OnTheMap Mobile





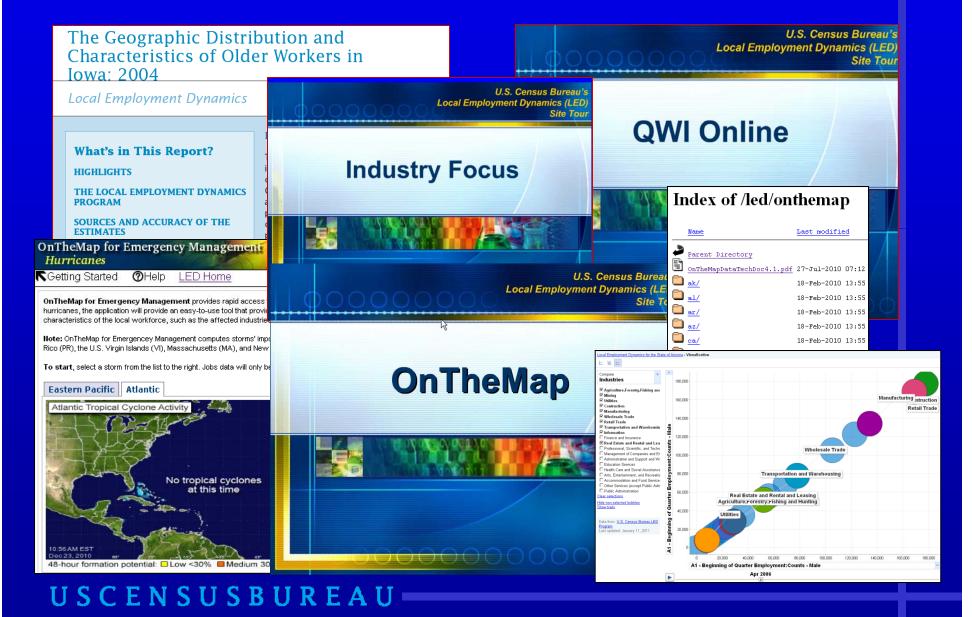




Heath Hayward
Geographer – LEHD Program
U.S. Census Bureau

2011 LED Annual Workshop March 9, 2011

LED Data Access

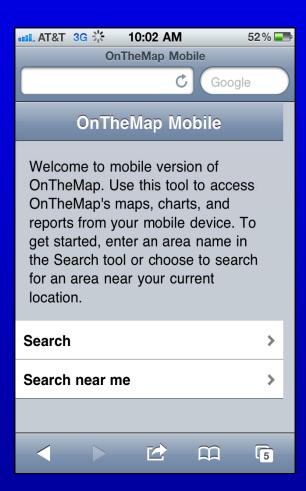


Mobile Internet

- U.S. consumers are estimated to buy 25 million tablets and 95 million smartphones in 2011.
- Within five years, more users will connect to the Internet over mobile devices than desktop PCs.
- Mobile data speeds and coverage must continue to grow with user demand

The Business Need

- Demand for mobile-enabled tools
- Make access to our data as easy and convenient as possible
- Innovation
- Target new users



What is OnTheMap Mobile?

- user-interface optimized for generating and viewing
 OnTheMap maps and reports on mobile devices (such as smartphones and tablets)
- leverage the Location-based services (LBS) functionality in mobile devices to offer an innovative new way of accessing local employment data based on your current location.



Why Use OnTheMap Mobile?

- Convenience
- Speed
- Location Services
 - Select any geography you are currently contained within
- Compatibility
 - Operating Systems IOS, Android, BlackBerry
 - Sizes phone or tablet

Video Demonstration

Contact Us

Comments/Suggestions
CES.local.employment.dynamics@census.gov
Patrick.Hayward@census.gov

Local Employment Dynamics http://lehd.did.census.gov

Join the Listservs
Lehd-onthemap@lists.census.gov
Lehd-general@lists.census.gov